Central Lancashire Local Plan Issues and Options Consultation

February 2020

Addendum to Annex 3 – Sites in Preston Rural East Map Corrections for sites 19P037, 19P054, 19P069



## **Corrected** Sites in Preston Rural East Ward

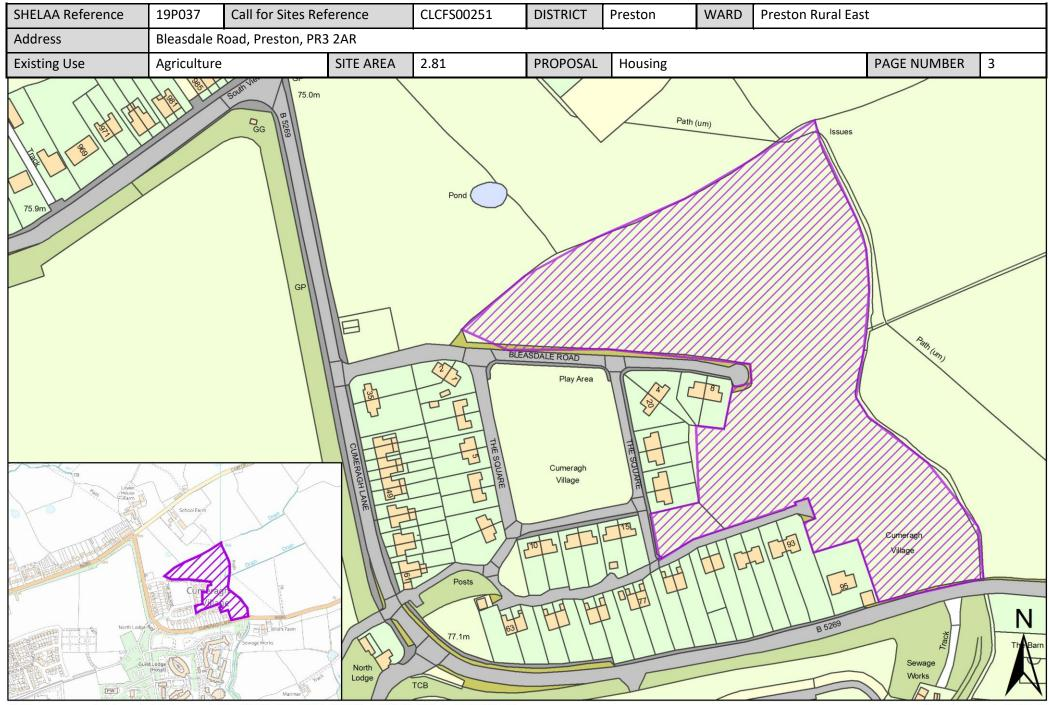
All corrected sites put forward for this ward are listed below.

A correction has been issued due to an incorrect plotting of the red line boundary for the sites in the original Annex 3 document and supplementary subdocument for Annex 3: Sites in Preston Rural East ward.

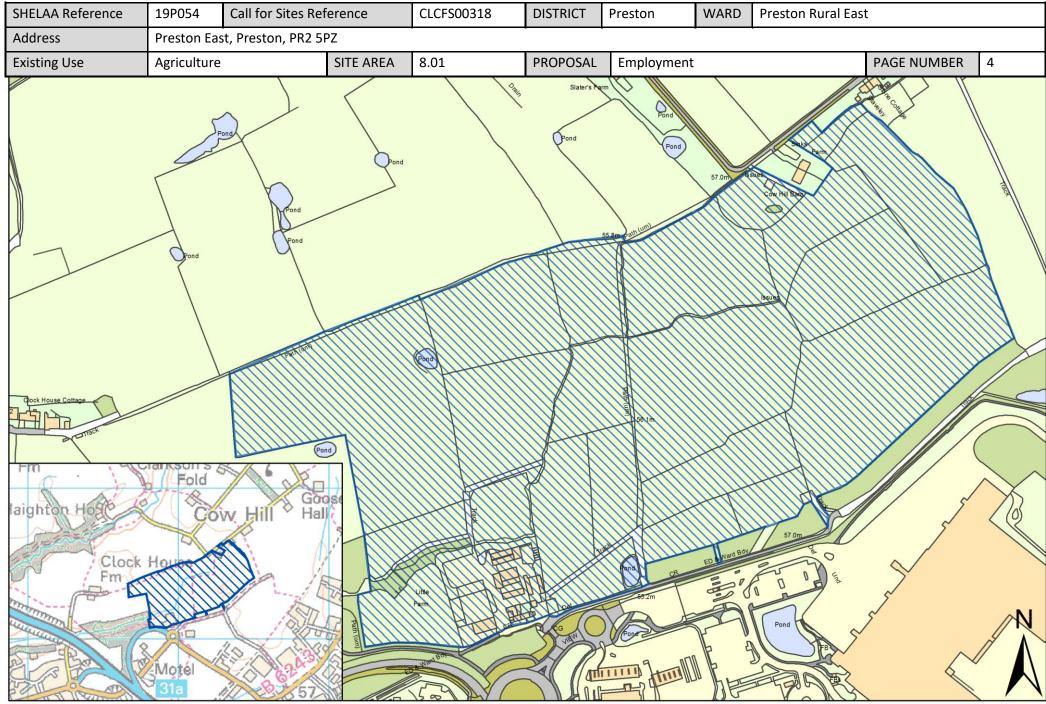
Call for Sites Reference	SHELAA Reference	Site Address	District	Ward	Site Area (Hectares)	Existing Use	Proposal
CLCFS00251	19P037	Bleasdale Road, Preston, PR3 2AR	Preston	Preston Rural East	2.81	Agriculture	Housing
CLCFS00318	19P054	Preston East, Preston, PR2 5PZ	Preston	Preston Rural East	8.01	Agriculture	Employment

The following site in Annex 3: Sites in Preston Rural East ward has been corrected to remove a portion of land at the request of the landowner.

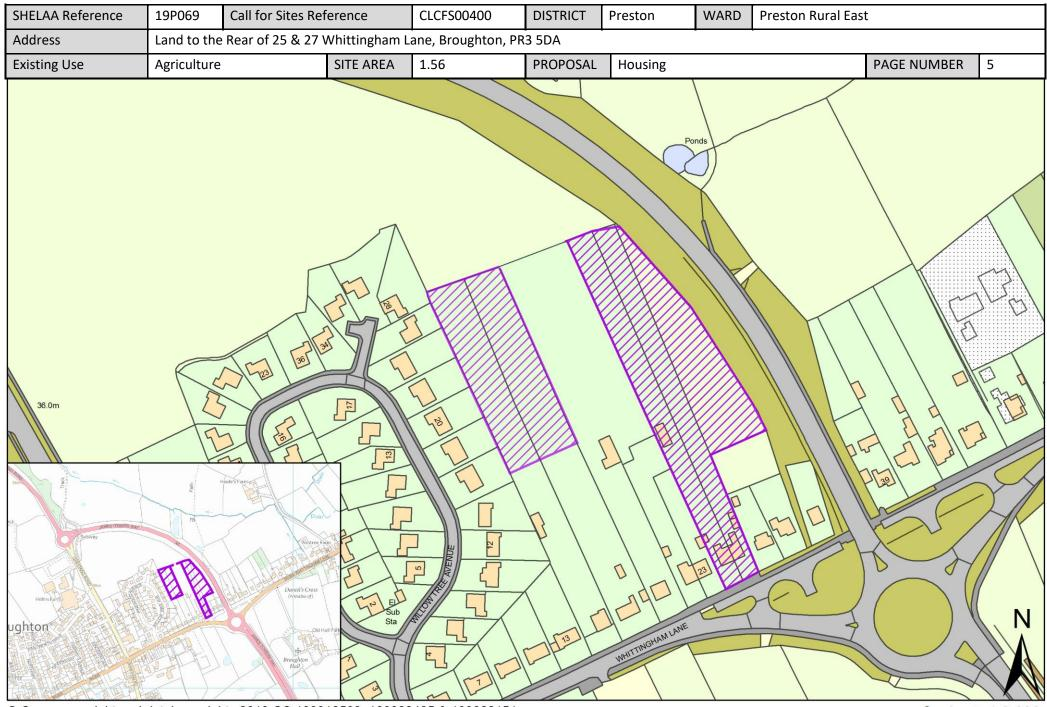
Call for Sites Reference	SHELAA Reference	Site Address	District	Ward	Site Area (Hectares)	Existing Use	Proposal
CLCFS00400	19P069	Land to the Rear of 25 & 27 Whittingham Lane, Broughton, PR3 5DA	Preston	Preston Rural East	1.56	Agriculture	Housing



© Crown copyright and database rights 2019 OS 100018509, 100022485 & 100022151



© Crown copyright and database rights 2019 OS 100018509, 100022485 & 100022151



© Crown copyright and database rights 2019 OS 100018509, 100022485 & 100022151