Central Lancashire Local Plan Issues and Options Consultation

November 2019

Annex 5 – Site Submissions Received for Chorley: Heath Charnock and Rivington



Introduction

As set out in Section 8 of the Central Lancashire Local Plan Issues and Options Consultation document (November 2019), we are currently looking for land to provide new homes, jobs and facilities in Central Lancashire to meet the predicted needs of a growing population, to 2036.

This section of the Annex comprises all sites which have been put forward for consideration in the Chorley area in this specific ward. These site suggestions were submitted through two Call for Sites exercises, during which stakeholders (including interested bodies such as landowners, developers and the public) had the opportunity to present land in their interest or ownership that was considered potentially suitable for future development. In addition, further sites were suggested by public bodies, which have also been included in this Annex for consideration.

We are seeking your comments on what has been submitted, and which sites you think should be taken forward.

How to Read this Document

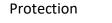
Sites are first grouped into electoral wards in Chorley, then listed by their SHELAA reference in ascending order. (The SHELAA refers to the Strategic Housing and Employment Land Availability Assessment, the exercise that was undertaken prior to the sites being presented at this Issues and Options stage.)

If you are looking for a specific site with a Call for Sites reference (e.g. CLCFS00001) you can find its corresponding SHELAA reference in the table to cross reference. If sites do not have a Call for Sites reference, these are sites which have been added in by Chorley Council.

All sites are pictured with a thick boundary colouration and hashing specific to their proposal type, these are detailed below. Sites also have an inset map in the bottom left corner, which shows the surrounding area at a larger scale to better display the area in context. All sites are shown at a scale appropriate to the size of the site, <u>see this Ordinance Survey (OS) guide to map scales</u> for help. North is always at the top of the page, indicated by the North arrow in the bottom right corner.

Legend





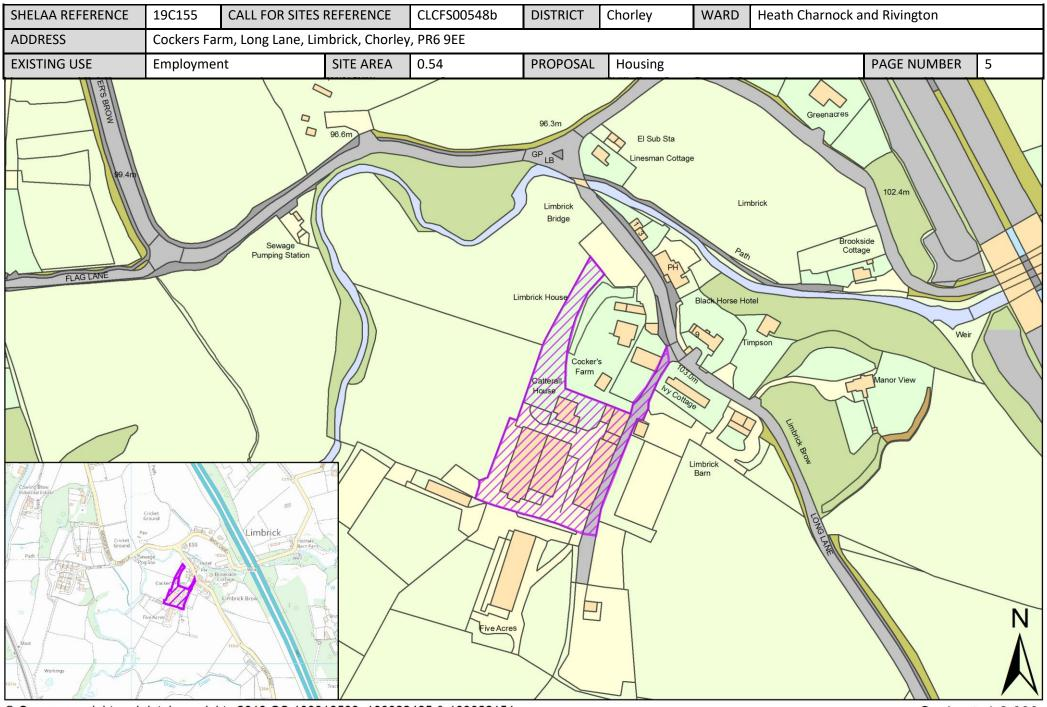
In addition to the proposal types shown on the legend above, some maps show this background. This is a base map image from the Ordnance Survey, used to show areas which are currently under construction.

If you need any help to understand this document or wish to contact us about any corrections, please contact the Central Lancashire Team by phone on 01257 515555, email us at <u>centrallancashireplan@chorley.gov.uk</u>, or write to us at: Civic Offices, Union Street, Chorley, PR7 1AL.

Site Plans: Heath Charnock and Rivington Ward, Chorley

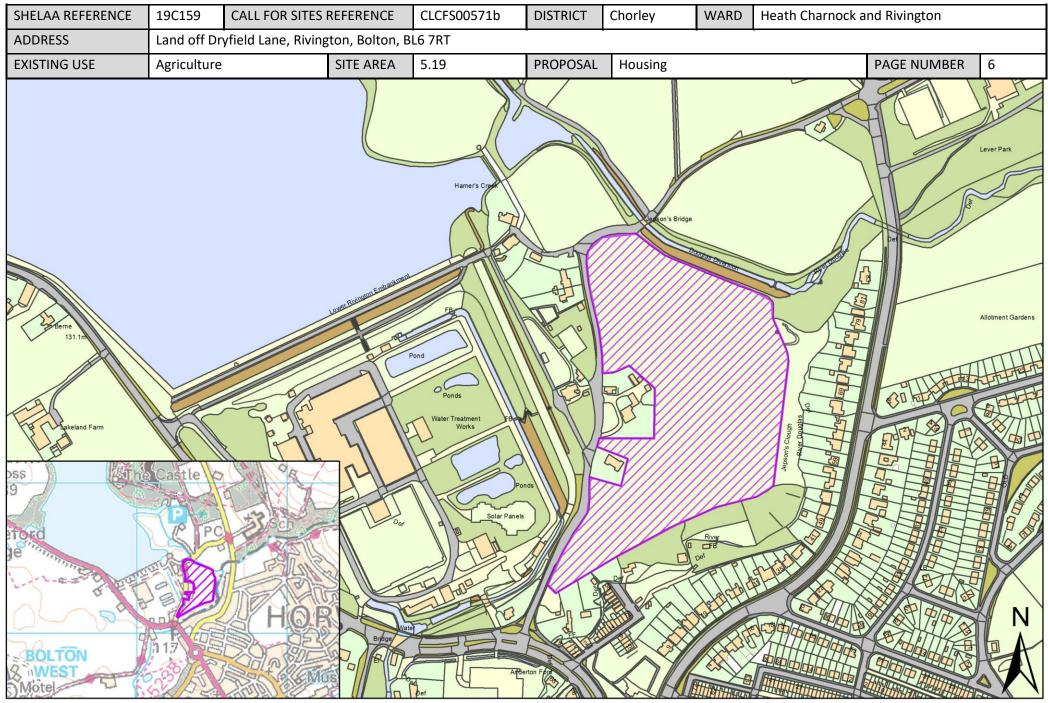
This section includes maps of the following sites.

Call for Sites Reference	SHELAA Reference	Site Address	District	Ward	Site Area (Hectares)	Existing Use	Proposal
CLCFS00548b	19C155	Cockers Farm, Long Lane, Limbrick, Chorley, PR6 9EE	Chorley	Heath Charnock and Rivington	0.54	Employment	Housing
CLCFS00571b	19C159	Land off Dryfield Lane, Rivington, Bolton, BL6 7RT	Chorley	Heath Charnock and Rivington	5.19	Agriculture	Housing



© Crown copyright and database rights 2019 OS 100018509, 100022485 & 100022151

Scale at: 1:2,000



© Crown copyright and database rights 2019 OS 100018509, 100022485 & 100022151

Scale at: 1:4,000